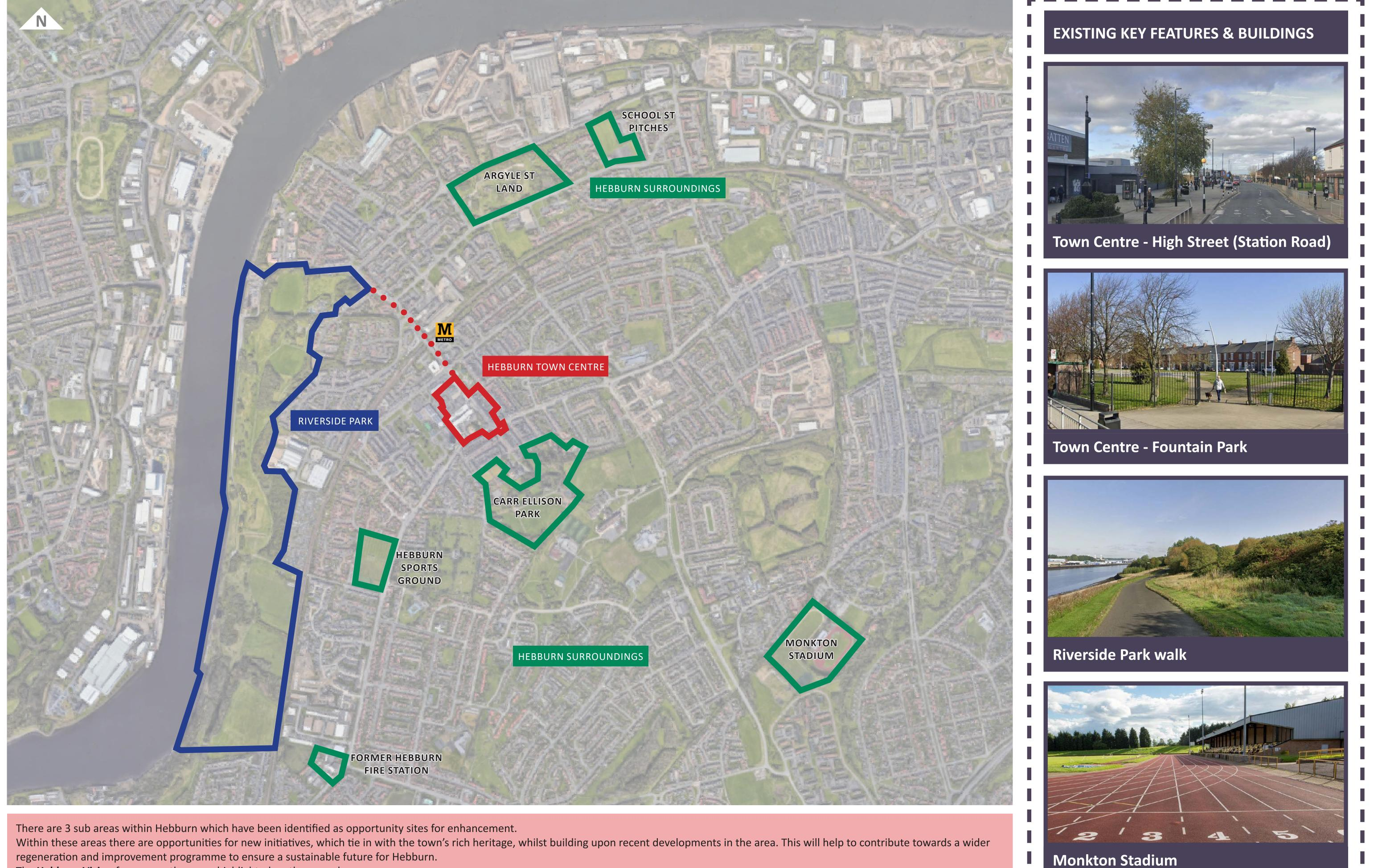
Our South Tyneside Conversation -Hebburn

Hebburn Area Context





regeneration and improvement programme to ensure a sustainable future for Hebburn.

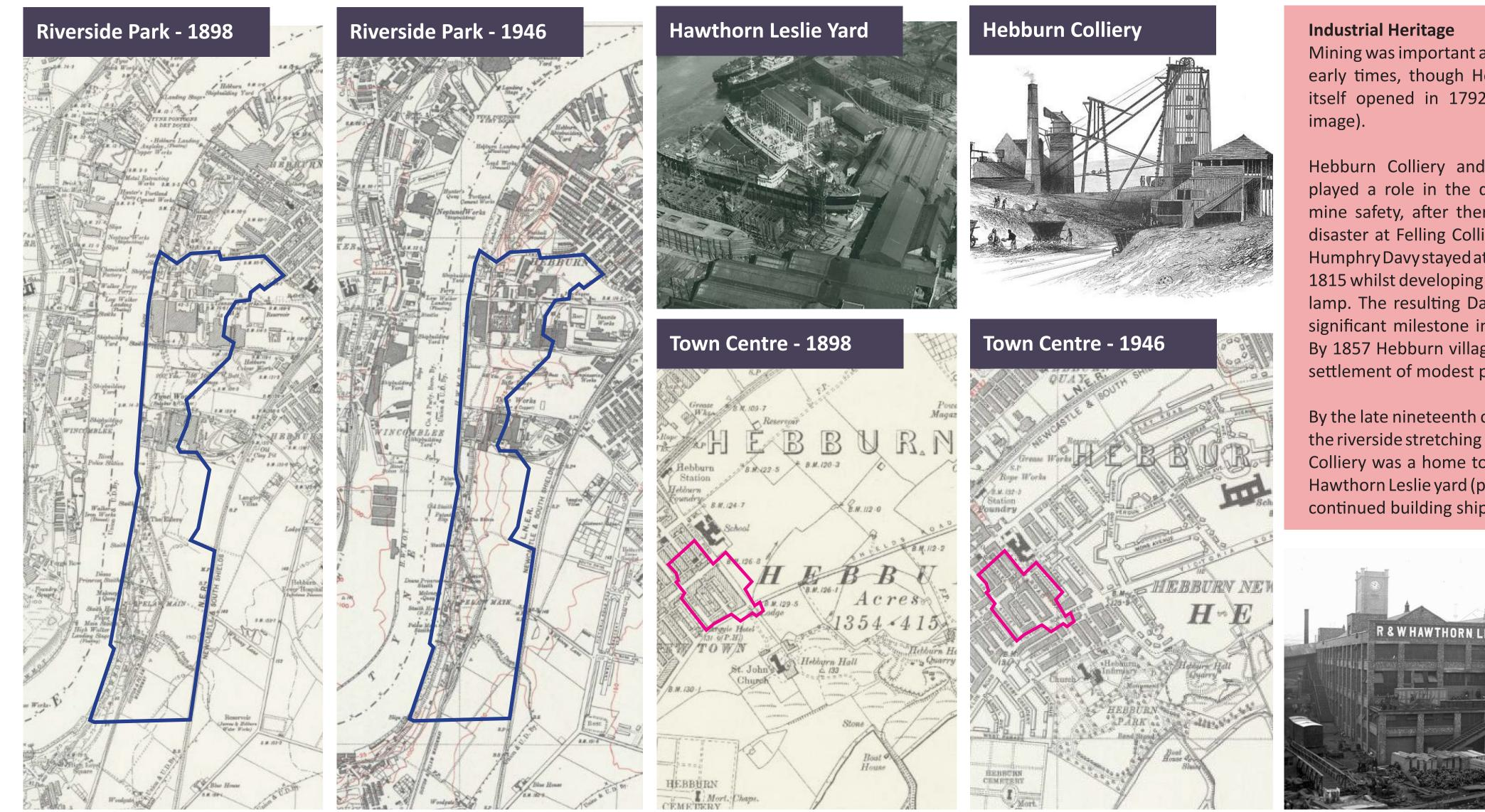
The **Hebburn Vision** focuses on the areas highlighted on the map above:

 Hebburn Town Centre The area includes the privately owned Mountbatten Shopping Centre, Station Road, Fountain Park and Hebburn Central leisure facility. • Riverside Park This comprises public open space leading from Pelaw at the south, heading north along the River Tyne and terminating at King George's Field. The top of the park is less than

half a mile away from Hebburn Town Centre via Station road where Hebburn Metro Station is located (see dotted red line).


Hebburn Surroundings

This area includes Hebburn Fire Station site, Hebburn Sports Ground (the home of Hebburn Town Football Club), Monkton Stadium (the home of Jarrow and Hebburn Athletics Club), the undeveloped land at Argyle Street, and the existing playing pitches at School Street. These existing playing pitches and sports grounds are an important element of Hebburn's past and future.



Mining was important at Hebburn from early times, though Hebburn Colliery itself opened in 1792 (see adjacent

Hebburn Colliery and Hebburn Hall played a role in the development of mine safety, after there was a major disaster at Felling Colliery in 1812. Sir Humphry Davy stayed at Hebburn Hall in 1815 whilst developing a miner's safety lamp. The resulting Davy Lamp was a significant milestone in mining safety. By 1857 Hebburn village was a mining settlement of modest proportions. By the late nineteenth century much of the riverside stretching east to Hebburn Colliery was a home to shipyards. The Hawthorn Leslie yard (photo above left) continued building ships until 1982. R & W HAWTHORN LESLIE & Cº U







Hebburn Hall

